TECHNICAL NOTE



Groundwater response to tidal fluctuations in wedge-shaped confined aquifers

Julián E. Cuello 1,2 · Luis Guarracino 1,2 · Leonardo B. Monachesi 2

Received: 15 September 2016 / Accepted: 16 March 2017 / Published online: 12 April 2017 © Springer-Verlag Berlin Heidelberg 2017

Abstract Most of the analytical solutions to describe tideinduced head fluctuations assume that the coastal aquifer has a constant thickness. These solutions have been applied in many practical problems ignoring possible changes in aquifer thickness, which may lead to wrong estimates of the hydraulic parameters. In this study, a new analytical solution to describe tide-induced head fluctuations in a wedge-shaped coastal aguifer is presented. The proposed model assumes that the aquifer thickness decreases with the distance from the coastline. A closed-form analytical solution is obtained by solving a boundary-value problem with both a separation of variables method and a change of variables method. The analytical solution indicates that wedging significantly enhances the amplitude of the induced heads in the aguifer. However, the effect on time lag is almost negligible, particularly near the coast. The slope factor, which quantifies the degree of heterogeneity of the aquifer, is obtained and analyzed for a number of hypothetical scenarios. The slope factor provides a simple criterion to detect a possible wedging of the coastal aquifer.

Keywords Groundwater flow · Analytical solutions · Tidal fluctuations · Coastal aquifers · Wedge-shaped aquifer

Introduction

The tide-induced method has become a very useful and practical tool for the estimation of hydraulic parameters in coastal aquifers (Carr and van der Kamp 1969; Trefry and Johnston 1998; Jha et al. 2003; Zhou 2008; Rotzoll et al. 2013; Zhou et al. 2015). Basically, this method consists of estimating the hydraulic diffusivity (hydraulic conductivity divided by specific storage) from the measurement and analysis of groundwater fluctuations induced by sea tides in wells located near the coastline. The tide-induced method is non-invasive and can be applied in coastal aquifers which are significantly affected by seawater intrusion or are located in highly polluted zones (Jha et al. 2003; Chattopadhyay et al. 2015). In these critical scenarios, the tide-induced method becomes an attractive alternative to the commonly used pumping tests. The interaction between coastal groundwater and sea tides has been extensively analyzed through analytical solutions. In the last decades, many analytical solutions to describe tideinduced head fluctuations have been obtained for a number of simplified aquifer models. Jacob (1950) and Ferris (1951) were the first to derive an analytical solution for a homogeneous confined aquifer that extends landward infinitely. This solution is simple and has been widely used for estimating hydraulic parameters in coastal aquifers (e.g. Carr and van der Kamp 1969; Rotzoll and El-Kadi 2008; Rotzoll et al. 2013; Zhou et al. 2015). However, the assumption of homogeneity of the aquifer has significant discrepancy from real aguifers, which may have spatial variations of the hydraulic properties or complex geometries of the aquifer layer (Li and Jiao 2003; Trefry and Bekele 2004).

The study of the heterogeneity of the hydraulic properties on tide-induced head fluctuations has been addressed by several researchers. Basically, three types of approaches have been employed in order to study such effects. The first



Luis Guarracino luisg@fcaglp.unlp.edu.ar

Facultad de Ciencias Astronómicas y Geofisicas, Universidad Nacional de La Plata (UNLP), Paseo del Bosque s/n, (1900), La Plata, Argentina

Consejo Nacional de Investigaciones Científicas y Técnicas (CONICET), Av. Rivadavia 1917, C1033AAJ Caba, Argentina

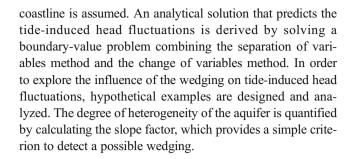
approach, referred to as the sub-region model, assumes that the heterogeneous aquifer can be represented by homogeneous sub-regions (Wang et al. 2015). Trefry (1999) presented comprehensive solutions for an aquifer consisting of an arbitrary number of contiguous homogeneous zones subjected to sinusoidal linear boundary conditions. Guo et al. (2010) obtained an analytical solution for an aquifer comprising two homogeneous contiguous zones and fit the observed data in a heterogeneous coastal aquifer in Dongzhai Harbor, China. In contrast, the second approach to handle aquifer heterogeneity assumes a continuous function to describe spatial variations of hydraulic properties. In two recent works (Monachesi and Guarracino 2011; Guarracino and Monachesi 2014) analytical solutions for alluvial aquifers where the hydraulic conductivity increases linearly and quadratically with the distance to the coastline were derived. The third approach considers statistically stationary random fields and can provide estimates of the correlation scale and variance of aquifer transmissivity or conductivity distributions (e.g. Trefry et al. 2011).

Most analytical solutions assume a single aquifer (one layer) or an aquifer system composed of two or more layers with simple geometries. Li and Jiao (2001) study the effect of storage in an aquifer system consisting of a confined aquifer overlain by a semi permeable layer that terminates at the coastline. Li et al. (2008) solved the same problem for an aquifer system that extends infinitely under the sea. Geng et al. (2009) considered a single confined aquifer that extends a finite distance under the sea with its submarine outlet covered by a thin layer. More recently, Guarracino et al. (2012) analyzed the mechanical effects on tide-induced head fluctuation in a coastal aquifer system that extends a finite distance under the sea.

All the aforementioned works assume that the aquifer (or aquifer system) has a constant thickness. This hypothesis is not always valid because nonuniformity in aquifer thickness is commonly reported (Rotzoll et al. 2013; Masterson et al. 2015). Hantush (1962a) developed an approximate theory to describe water flow in aquifers of varying thickness showing that the effect of heterogeneity could be significant. To the authors' knowledge, there are no analytical solutions that describe tide-induced head fluctuations in aquifers which have a non-uniform thickness.

In the case of volcanic islands or continental coastlines with shallow crystalline basement, sediments can be deposited near the coast forming wedge-shaped aquifers. These aquifers have a finite length and a thickness that increases from inland to coastline (e.g. Rotzoll et al. 2013; Trapp 1992). In general terms, the way in which the aquifer thickness decreases will depend on the deposition pattern and coastal morphology—for example, Hantush (1962b, c) proposes both linear and exponential laws to describe aquifer thickness in groundwater flow equations.

In this article, a finite wedge-shaped aquifer having a thickness that decreases quadratically with the distance to the



Mathematical model and analytical solution

Let us consider a wedge-shaped confined aquifer of length L in contact with the sea as shown in Fig. 1. For the mathematical description of the problem, let the x-axis be perpendicular to the coastline, horizontal and positive landward, with the origin at the coastline. The datum of the induced head fluctuations is the mean water level. As it is mentioned in the 'Introduction', linear and exponential laws have been proposed to describe aquifer thicknesses (Hantush 1962b, c). In this study a quadratic law is proposed, which can be considered an intermediate between linear and exponential decreasing of the aquifer thickness. The quadratic law also allows to obtain a closed-form analytical solution for the tide-induced head fluctuation. The aquifer thickness b(x) ($0 \le x < L$) is assumed to decrease with the distance to the coastline according to the following law:

$$b(x) = b_0 \left(1 - \frac{x}{L}\right)^2 \tag{1}$$

where b_0 is the aquifer thickness at the coastline (x = 0).

In order to derive an analytical solution, the following assumptions are made: the flow in the confined aquifer is horizontal and obeys Darcy's law; the effect of density variations on water flow is neglected; the hydraulic conductivity $K_{\rm s}$ (LT⁻¹) and the specific storativity $S_{\rm s}$ (L⁻¹) are constant. According to these assumptions, tide-induced head fluctuations are described by the equation (Bear 1972):

$$\frac{\partial}{\partial x} \left(T(x) \frac{\partial h}{\partial x} \right) = S(x) \frac{\partial h}{\partial t} \tag{2}$$

where h(x, t) is the groundwater head (L), t the time (T), $T(x) = K_s b(x)$ the transmissivity (L²T⁻¹) and $S(x) = S_s b(x)$ the storativity (–). Assuming that the sea tide can be described by a sinusoidal function, the boundary condition at the sea-aquifer interface (x = 0) can be expressed as:

$$h(0,t) = A\cos(\omega t) \tag{3}$$

where A is the tidal amplitude (L) and ω the tidal angular frequency (T⁻¹). It is important to remark that since the differential problem is linear, solutions for multiple-constituents



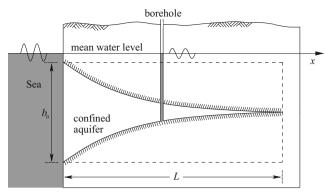


Fig. 1 Schematic profiles of a wedge-shaped confined aquifer and a box-shaped confined aquifer (dashed line)

tides can be obtained using the superposition principle. At the inland edge of the aquifer (x = L) the following no-flow boundary condition is imposed:

$$\lim_{x \to L} \left(T(x) \frac{\partial h}{\partial x} \right) = 0 \tag{4}$$

The exact analytical solution of Eqs. (2)–(4) can be obtained by re-writing the equations in complex form and using the separation of variables method and change of variables method. The exact analytical solution is as follows:

$$h(x,t) = \frac{Ap}{\left(1 - x/L\right)} \left\{ e^{ax} \cos(\omega t + ax) - e^{a(2L - x)} \cos[\omega t + a(2L - x)] \right\} - \frac{Aq}{\left(1 - x/L\right)} \left\{ e^{ax} \sin(\omega t + ax) - e^{a(2L - x)} \sin[\omega t + a(2L - x)] \right\}$$

$$(5)$$

where

$$p = \frac{1 - e^{2aL}\cos(2aL)}{1 - e^{2aL}\cos(2aL) + e^{4aL}}, \quad q$$

$$= \frac{e^{2aL}\sin(2aL)}{1 - e^{2aL}\cos(2aL) + e^{4aL}}$$
(6)

being $a = \sqrt{\frac{\omega S_s}{2K_s}}$ the tidal propagation parameter (Li and Jiao 2001). The derivation of Eq. (5) is presented in detail in Appendix 1.

In the next section, the derived solution of Eq. (5) is discussed and compared with the analytical solution for a finite aquifer of constant thickness. Note that, taking the limit $L \to \infty$ in Eqs. (5) and (6), h(x, t) tends to:

$$h(x,t) = Ae^{-ax}\cos(\omega t - ax) \tag{7}$$

which is the analytical solution obtained by Jacob for a constant thickness aquifer of infinite length.

Results and discussion

To explore the effect of wedging on tide-induced head fluctuations, hypothetical examples are designed and analyzed. As a first example, the predicted responses of the proposed model are compared with the ones obtained for an aquifer of the same length but with a constant thickness (box-shaped aquifer). A schematic profile of a box-shaped confined aquifer is shown in Fig. 1.

The exact analytical solution for this case is as follows:

$$h(x,t) = Ap \Big\{ e^{-ax} \cos(\omega t - ax) + e^{-a(2L - x)} \cos[\omega t - a(2L - x)] \Big\} - Aq \Big\{ e^{-ax} \sin(\omega t - ax) + e^{-a(2L - x)} \sin[\omega t - a(2L - x)] \Big\}$$
(8)

where

$$p = \frac{1 + e^{-2aL}\cos(2aL)}{1 + e^{-2aL}\cos(2aL) + e^{-4aL}}, \quad q$$
$$= \frac{e^{-2aL}\sin(2aL)}{1 + e^{-2aL}\cos(2aL) + e^{-4aL}}$$
(9)

Appendix 2 contains a detailed derivation of the analytical solution of Eq. (8).

In order to test Eqs. (5) and (8), it is assumed that both wedge-shaped and box-shaped aquifers have a length L =150 m, hydraulic conductivity $K_s = 50$ m day⁻¹, specific storativity $S_s = 3 \times 10^{-3} \text{ m}^{-1}$ and hydraulic diffusivity D = $K_s/S_s = 5 \times 10^4 \text{ m}^2 \text{ day}^{-1}$. The sea tide is assumed to be semi-diurnal (period of 12.4 h) with amplitude A = 1 m. Figure 2 shows time variations of the tide-induced head fluctuations computed for three different distances from the coastline: x = 30 m, x = 75 m and x = 120 m. It can be observed that, in the three cases, the head fluctuations induced in the wedgeshaped aquifer have larger amplitudes than in the box-shaped aquifer. The effect on time-lags between sea tides and induced heads is less significant, but smaller time-lags are obtained in the wedge-shaped aquifer. Also note that the difference between the head fluctuations predicted by both models increases with the distance to the coast.

The previous example demonstrates that the effect of wedging on head fluctuations could be important and should be considered in order to correctly assess the hydraulic behavior of the aquifer. For a better understanding of this effect, the amplitude $h_{\rm max}$ and time lag $t_{\rm lag}$ as functions of the distance to the coastline are computed using the following expressions:

$$h_{\max}(x) = \sqrt{y_{\rm r}^2(x) + y_{\rm i}^2(x)} \tag{10}$$

$$t_{\text{lag}}(x) = -\frac{1}{\omega} \tan^{-1} \left(\frac{y_i(x)}{y_r(x)} \right) \tag{11}$$



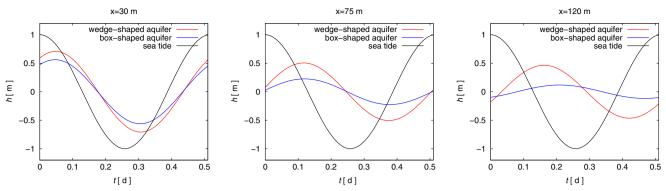


Fig. 2 Time variations of the tide-induced head fluctuations estimated for three different distances from the coastline. Sea tide is included in the figure

where $v_r(x)$ and $v_i(x)$ are respectively the real and imaginary parts of the complex solution v(x) defined in Appendix 1 (solution of the differential problem Eqs. 18–20).

Figure 3 shows the amplitude and time lag for six different aguifer lengths using Eqs. (10) and (11). As a reference, the figure includes the curves of the Jacob model which is valid for a homogeneous aquifer of constant thickness and infinite length. As can be observed, the shorter the length of the aquifer, the higher the amplitude of the induced tide. The amplitude curves tend progressively to the Jacob model as the length of the aguifer increases. On the other hand, time-lag curves converge to the Jacob model near the coast. The range of convergence increases with the length of the aquifer (for example for L = 250 m, the predicted curve fits the Jacob model between 0 and 175 m).

It is important to remark that, although the time-lag curves are coincident with the Jacob model near the coast, the amplitude curves of both models are significantly different (see Fig. 3). This behavior would lead to inconsistencies if diffusivity values are estimated from amplitude and time-lag data using the classical procedure based on Jacob model.

In order to quantify these inconsistencies, Trefry and Bekele (2004) introduce the slope factor (SF) defined by the following expressions:

$$SF(x) = \sqrt{\frac{D_{\text{amp}}}{D_{\text{pha}}}}$$
 (12)

$$D_{\rm amp} = \frac{x^2 \omega}{2\ln^2[h_{\rm max}(x)]} \tag{13}$$

$$D_{\text{amp}} = \frac{x^2 \omega}{2 \ln^2 [h_{\text{max}}(x)]}$$

$$D_{\text{pha}} = \frac{x^2}{2 \omega t_{\text{lag}}^2(x)}$$
(13)

where $D_{\rm amp}$ and $D_{\rm pha}$ are the hydraulic diffusivities obtained from amplitude and time-lag data, respectively. For a homogeneous aquifer, tide-induced heads are described by the Jacob model, so the diffusivities D_{amp} and D_{pha} are equivalent and SF(x) is constant and equal to 1. For an inhomogeneous aquifer, the slope factor deviates from 1 and then it can be considered a measurement of the heterogeneity degree of the aguifer. Based on the analysis of different sets of data, Trefry and Bekele (2004) reported slope factor values that range from 0.3 to 2.1.

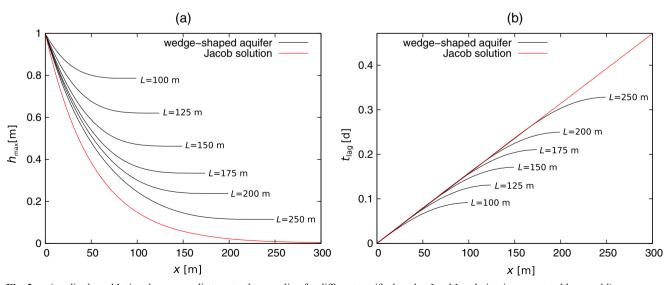


Fig. 3 a Amplitude and b time lag versus distance to the coastline for different aquifer lengths. Jacob's solution is represented by a red line



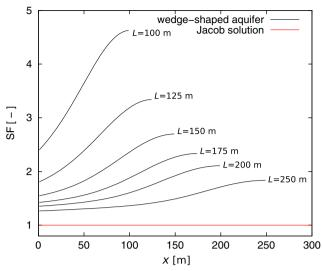


Fig. 4 Slope factors versus distance to the coastline for different aquifer lengths. The Jacob solution is represented by a *red line*

Figure 4 shows slope factor values obtained from Eqs. (12)–(14) for six different wedge-shaped aquifer lengths as functions of x. As a reference, the figure includes the slope factor curve for the Jacob model. It can be seen that, in all cases, slope factor values are greater than 1 and increase with the distance to the coastline. The slope factor curves gradually approach the Jacob model as the aquifer length increases. The use of the classical method in wedge-shaped aquifers can lead to significant errors in the estimation of hydraulic diffusivity—for example, for an aquifer length of 250 m, at x = 100 m, a difference of 86% in the estimation of diffusivity from time-lag and amplitude data is obtained.

Conclusions

In this study, a new analytical solution to describe the effect of the aquifer wedging on tide-induced head fluctuations has been derived. The aquifer is assumed to be finite with a thickness that decreases quadratically with the distance to the coastline. For this particular geometry, a simple closed-form analytical solution is obtained. This solution is compared with analytical solutions for both finite and infinite constant thickness aquifer models. The wedging produces a significant enhancement of the amplitude of tide-induced heads but a minor effect on time lag which remains linear near the coast. This behavior in amplitude and phase signals could be attributed to the common case of an aquifer of constant thickness (Jacob model) and may lead to a wrong estimation of hydraulic parameters. In these

cases, the value of the slope factor can be used to predict a possible wedging of the aquifer.

Acknowledgements This work was supported by the Consejo Nacional de Investigaciones Científicas y Técnicas (CONICET), Agencia Nacional de Promoción Científica y Tecnológica (ANPCyT), and Comisión de Investigaciones Científicas (CIC) of Argentina. The authors are grateful for the valuable comments and contributions of Editor Dr. Martin Appold and two anonymous reviewers.

Appendix 1

Let H(x,t) be a complex function that satisfies the following boundary value problem:

$$\frac{\partial}{\partial x} \left(T(x) \frac{\partial H}{\partial x} \right) = S(x) \frac{\partial H}{\partial t} \tag{15}$$

$$H(0,t) = Ae^{i\omega t} \tag{16}$$

$$\lim_{x \to L} \left(T(x) \frac{\partial H}{\partial x} \right) = 0 \tag{17}$$

Because h(x,t) is the solution of Eqs. (2)–(4), it follows that $h(x,t) = \Re[H(x,t)]$, where \Re denotes the real part of the complex expression. Substituting $H(x,t) = y(x)e^{i\omega t}$ into Eqs. (15)–(17) yields:

$$\left(1 - \frac{x}{L}\right) \frac{d^2 y}{dx^2} - \frac{2}{L} \frac{dy}{dx} - i2a^2 \left(1 - \frac{x}{L}\right) y = 0 \tag{18}$$

$$y(0) = A \tag{19}$$

$$\lim_{x \to L} \left(1 - \frac{x}{L} \right)^2 \frac{dy}{dx} = 0 \tag{20}$$

where y(x) is a complex function.

In order to find the general solution of Eq. (18), the following change of variables is proposed:

$$v(x) = \left(1 - \frac{x}{L}\right) y(x) \tag{21}$$

Replacing Eq. (21) into Eqs. (18)–(20) gives:

$$\frac{d^2v}{dx^2} - 2ia^2v = 0\tag{22}$$

$$v(0) = A \tag{23}$$

$$\lim_{x \to L} \left(1 - \frac{x}{L} \right) \frac{dv}{dx} + \frac{v(x)}{L} = 0 \tag{24}$$

By solving Eqs. (22)–(24), one obtains Eq. (5) as the solution of the initial differential problem (Eqs. 2–4).



Appendix 2

In case of having a constant thickness aquifer of finite length, the problem stated by Eqs. (2), (3) and (4) reduces to:

$$\frac{\partial^2 h}{\partial x^2} = \frac{S_s}{K_s} \frac{\partial h}{\partial t} \tag{25}$$

$$h(0,t) = A\cos(\omega t) \tag{26}$$

$$\lim_{x \to L} \left(\frac{\partial h}{\partial x} \right) = 0 \tag{27}$$

The solution h(x, t) can be obtained as $h(x, t) = \Re[H(x, t)]$, where H(x, t) satisfies:

$$\frac{\partial^2 H}{\partial x^2} = \frac{S_s}{K_s} \frac{\partial H}{\partial t} \tag{28}$$

$$H(0,t) = Ae^{i\omega t} \tag{29}$$

$$\frac{\partial H}{\partial \mathbf{r}} = 0 \tag{30}$$

Let us define $H(x, t) = v(x)e^{i\omega t}$. In this case v(x) must verify:

$$\frac{d^2y}{dy^2} - 2ia^2y = 0 (31)$$

$$y(0) = A \tag{32}$$

$$\lim_{r \to I} \frac{dy}{dr} = 0 \tag{33}$$

The solution of the boundary value problem (Eqs. 31–33) is:

$$y(x) = A \frac{\left(e^{-2(1+i)aL}e^{(1+i)ax} - e^{-(1+i)ax}\right)}{1 + e^{-2(1+i)aL}}$$
(34)

Finally, the following solution for the initial differential problem (Eqs. 25–27) is obtained:

$$h(x,t) = Ap \left\{ e^{-ax} \cos(\omega t - ax) + e^{-a(2L - x)} \cos[\omega t - a(2L - x)] \right\} - Aq \left\{ e^{-ax} \sin(\omega t - ax) + e^{-a(2L - x)} \sin[\omega t - a(2L - x)] \right\}$$
(35)

where

$$p = \frac{1 + e^{-2aL}\cos(2aL)}{1 + e^{-2aL}\cos(2aL) + e^{-4aL}}, \quad q$$
$$= \frac{e^{-2aL}\sin(2aL)}{1 + e^{-2aL}\cos(2aL) + e^{-4aL}}$$
(36)

Note that, as in the case of the wedge-shaped aquifer, taking the limit $L \to \infty$, h(x, t) leads to Jacob's solution (Eq. 7).



References

- Bear J (1972) Dynamics of fluids in porous media. Dover, New York Carr PA, van der Kamp G (1969) Determining aquifer characteristics by the tidal methods. Water Resour Res 5(5):1023–1031
- Chattopadhyay PB, Vedanti N, Singh VS (2015) A conceptual numerical model to simulate aquifer parameters. Water Resour Manag 29:771–784
- Ferris JG (1951) Cyclic fluctuations of water level as a basis for determining aquifer transmissibility. Int Assoc Hydrol Sci Publ 33:148–155
- Geng X, Li H, Boufadel MC, Liu S (2009) Tide-induced head fluctuations in coastal aquifer: effects of the elastic storage and leakage of the submarine outlet-capping. Hydrogeol J 17:1289–1296
- Guarracino L, Monachesi LB (2014) An analytical solution of tideinduced head fluctuations in an inhomogeneous coastal aquifer. Earth Syst Sci 475:480
- Guarracino L, Carrera J, Vázquez-Suñé E (2012) Analytical study of hydraulic and mechanical effects on tide-induced head fluctuation in a coastal aquifer system under the sea. J Hydrol 450–451:150–158
- Guo H, Jiao JJ, Li H (2010) Groundwater response to tidal fluctuations in a two-zone aquifer. J Hydrol 381:364–371
- Hantush MS (1962a) Flow of ground water in sands of non-uniform thickness, part 1: flow in a wedge-shaped aquifer. J Geophys Res 67:703–709
- Hantush MS (1962b) Flow of ground water in sands of non-uniform thickness, part 2, approximate theory. J Geophys Res 67:711–720
- Hantush MS (1962c) Flow of ground water in sands of non-uniform thickness, part 3: flow to wells. J Geophys Res 67:1527–1534
- Jacob CE (1950) Flow of groundwater. In: Rouse H (ed) Engineering hydraulics. Wiley, New York, 1950 pp
- Jha MK, Kamii Y, Chikamori K (2003) On the estimation of phreatic aquifer parameters by the tidal response technique. Water Resour Manag 17:69–88
- Li G, Li H, Boufadel MC (2008) The enhancing effect of the elastic storage of the seabed aquitard on the tide-induced groundwater head fluctuation in confined submarine aquifer systems. J Hydrol 350(1-2):83–92
- Li H, Jiao JJ (2001) Analytical studies of groundwater-head fluctuation in a coastal confined aquifer overlain by a semi-permeable layer with storage. Adv Water Resour 24(5):565–573
- Li H, Jiao JJ (2003) Influence of tide on the mean water table in an unconfined, anisotropic, inhomogeneous coastal aquifer. Adv Water Resour 26:9–16
- Masterson JP, Pope JP, Monti J, Nardi MR, Finkelstein JS, Mc-Coy KJ (2015) Hydrogeology and hydrologic conditions of the Northern Atlantic Coastal Plain aquifer system from Long Island, New York, to North Carolina. US Geol Surv Sci Invest Rep 2013-5133
- Monachesi LB, Guarracino L (2011) Exact and approximate analytical solutions of groundwater response to tidal fluctuations in a theoretical inhomogeneous coastal confined aquifer. Hydrogeol J 19:1443–1449
- Rotzoll K, El-Kadi AI (2008) Estimating hydraulic properties of coastal aquifers using wave setup. J Hydrol 353:201–213
- Rotzoll K, Gingerich SB, El-Kadi AI (2013) Estimating hydraulic properties from tidal attenuation in the Northern Guam Lens aquifer, territory of Guam, USA. Hydrogeol J 21:643–654
- Trapp H (1992) Hydrogeologic framework of the Northern Atlantic Coastal Plain in parts of North Carolina, Virginia, Maryland, Delaware, New Jersey, and New York. US Geol Surv Prof Pap 1404-G, pp 1–59
- Trefry MG (1999) Periodic forcing in composite aquifers. Adv Water Resour 22:645–656
- Trefry MG, Bekele E (2004) Structural characterization of an island aquifer via tidal methods. Water Resour Res 40, W01505, 21pp
- Trefry MG, Johnston CD (1998) Pumping test analysis for a tidally forced aquifer. Groundwater 36:427–433

- Trefry MG, McLaughlin D, Lester DR, Metcalfe G, Johnston CD, Ord A (2011) Stochastic relationships for periodic responses in randomly heterogeneous aquifers. Water Resour Res 47:W08527. doi:10.1029/2011WR010444
- Wang Q, Zhan H, Tang Z (2015) Two-dimensional flow response to tidal fluctuation in a heterogeneous aquifer-aquitard system. Hydrol Process 29(6):927–935
- Zhou X (2008) Determination of aquifer parameters based on measurements of tidal effects on a coastal aquifer near Beihai, China. Hydrol Process 22:3176–3180
- Zhou X, Song C, Li T, Chen R, Zhang H, Zhao J, Cao Q (2015) Estimation of aquifer parameters using tide-induced groundwater level measurements in a coastal confined aquifer. Environ Earth Sci 73:2197–2204

